

COMMONWEALTH OF VIRGINIA



COUNTY OF HENRICO

May 20, 2014

Verizon Wireless Attn: Mr. Stuart Squier 3126 W. Cary Street #604 Richmond, VA 23221

Re: Provisional Use Permit PUP2014-00009

Dear Mr. Squier:

The Board of Supervisors at its meeting on May 13, 2014, granted your request for a Provisional Use Permit under Sections 24-95(a)(3), 24-120 and 24-122.1 of Chapter 24 of the County Code in order to construct a monopole-style telecommunications tower up to 199' in height and related equipment on part of Parcel 794-745-8161, subject to the following conditions:

- If the use of the tower for communication purposes is discontinued for 180 days, the
 antennas and all related structures shall be removed from the site within ninety (90)
 days. Within ten (10) business days after written request by the County, the owner of
 the antennas and equipment shall provide the County with written confirmation of the
 status of the facility, the number of and identity of users, available co-location space
 and such additional information as may be reasonably requested.
- Application for a building permit to install the telecommunication tower must be made within one year after the Provisional Use Permit is granted by the Board of Supervisors, unless an extension of time is granted by the Director of Planning upon a written request by the applicant.
- The applicant shall obtain approval from the Planning Commission should the FAA
 require the addition of standard obstruction marking and lighting (i.e. red lighting and
 orange and white striping) to the telecommunication tower. Any changes to the
 proposed galvanized finish of the telecommunication tower shall be submitted to the
 Director of Planning for approval.
- 4. When site construction is initiated as a result of this Provisional Use Permit, the applicant shall complete requirements prescribed by Chapter 10 of the Henrico County Code. In particular, land disturbance of more than 2,500 square feet will require that construction plans include a detailed drainage and erosion control plan prepared by a professional engineer certified in the State of Virginia. Ten (10) sets of

the construction plans shall be submitted to the Department of Public Works for approval.

- If ownership of the lease is transferred to another provider, the new owner shall submit a Transfer of Provisional Use Permit.
- The height of the telecommunication tower and all equipment shall not exceed 199 feet.
- This permit shall apply only to the 2,500 square foot lease area identified in Exhibits A and B (see case file).
- The co-location of as many additional users as technically feasible shall be allowed at this site.
- Prior to the co-location of any carrier's antennas or addition of equipment lease space, a revised site plan and equipment placement details shall be submitted to the Planning Department for approval.
- 10. Any UHF, VHF or other type of receivers/transmitters that would interfere with the County's Division of Police emergency communications are prohibited from this telecommunication tower. The County shall have the right to install antennas and other equipment on the tower as well as place support equipment within the ground lease area, provided that all antennas and other equipment are compatible with other parties' use of the tower.
- A landscaping plan will be submitted with the building permit application in accordance with Exhibit B (see case file).
- 12. A minimum 8 foot tall privacy fence constructed with solid boards of recycled plastic, engineered plastic or similar composite material shall enclose the entire equipment compound area. Construction drawings and color samples shall be submitted with the building permit or Plan of Development application for approval by the Planning Department.
- 13. Unless dead or diseased, the existing trees on the subject property within 100 feet of the proposed lease area shall be preserved and shall not be pruned to reduce their height.
- 14. Electric wires and other cables shall be prohibited on the exterior of the telecommunication tower.

Verizon Wireless May 20, 2014 Page 3

The Planning Department has been advised of the action of the Board of Supervisors and requested to revise its records.

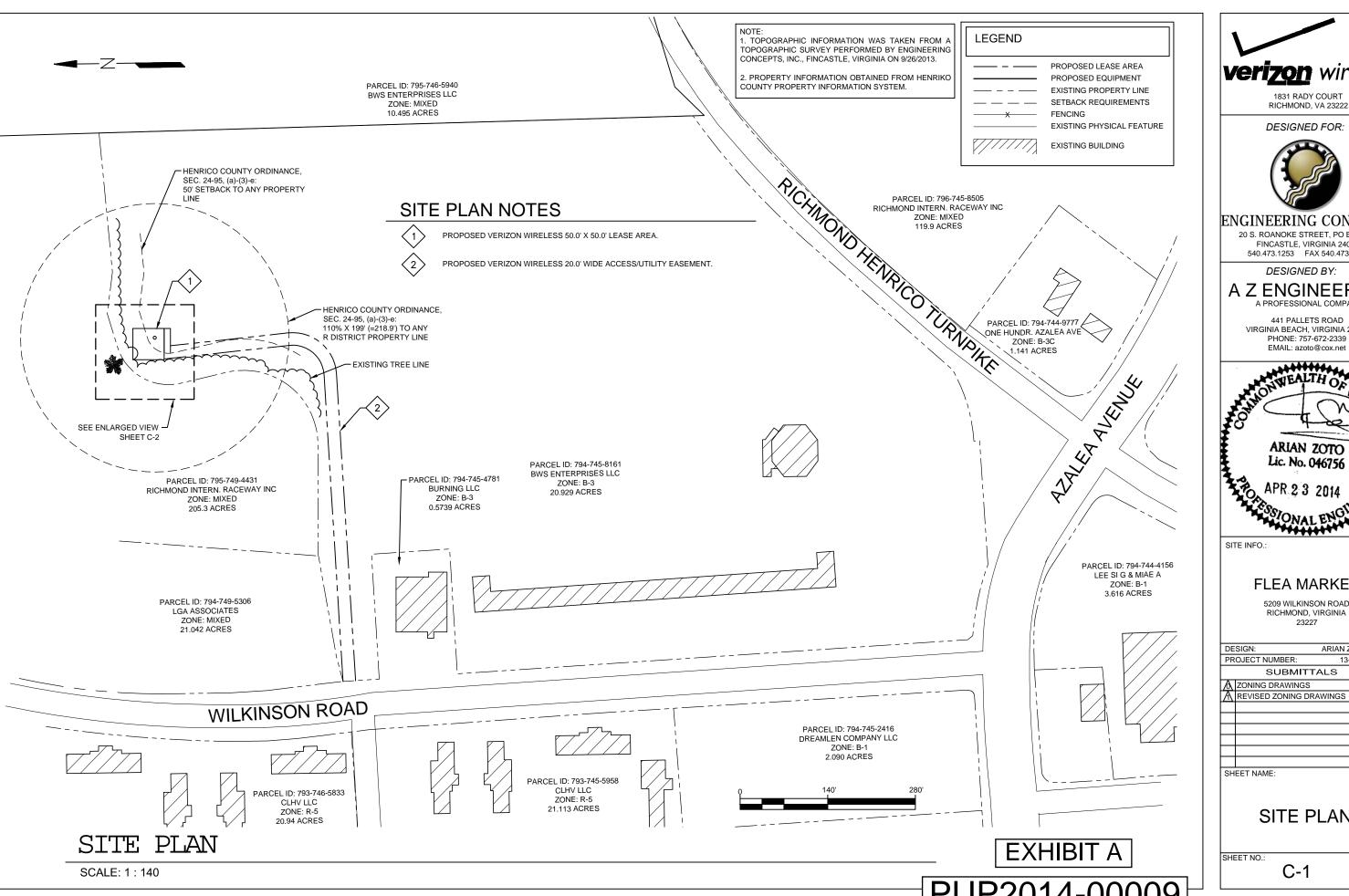
Sincerely,

John A. Vithoulkas County Manager

pc: BWS Enterprises, LLC

Director, Real Estate Assessment

Police, Special Services







20 S. ROANOKE STREET, PO BOX 619 FINCASTLE, VIRGINIA 24090 540.473.1253 FAX 540.473.1254

A Z ENGINEERING

VIRGINIA BEACH, VIRGINIA 23454 PHONE: 757-672-2339 EMAIL: azoto@cox.net

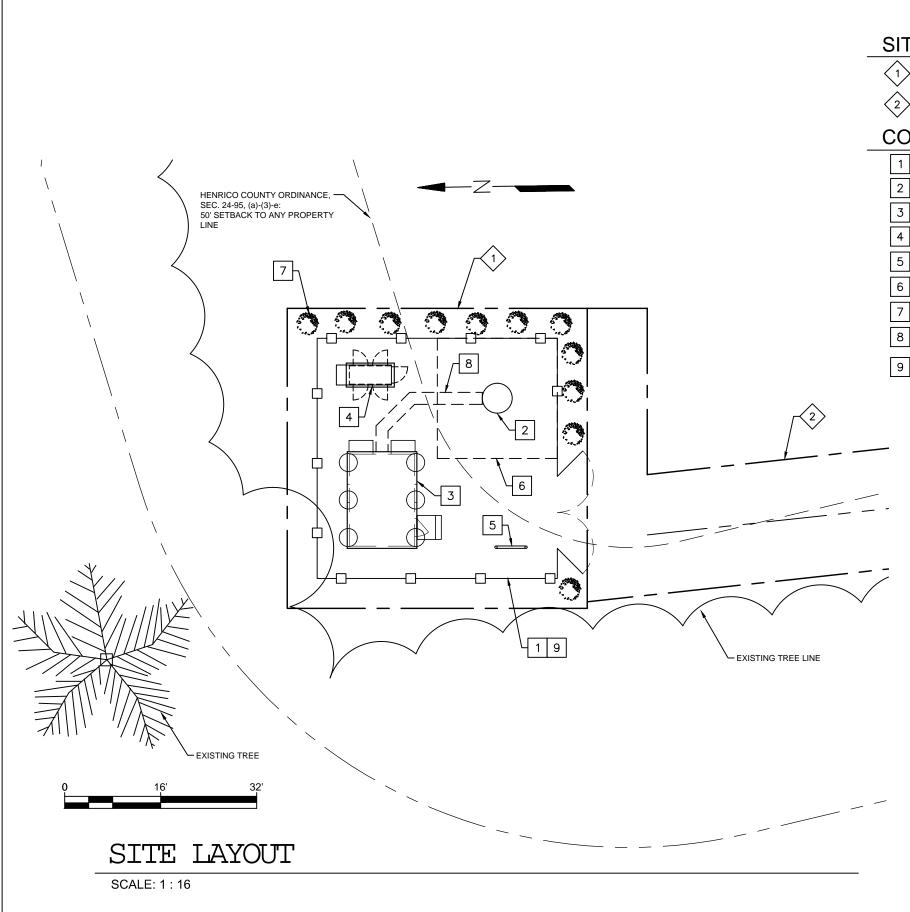


FLEA MARKET

5209 WILKINSON ROAD RICHMOND, VIRGINIA

DE	SIGN:	ARIAN Z	OTO P.E.		
-	OJECT NUMBER:	13-023			
	SUBMITT	TALS	-		
Λ	ZONING DRAWINGS		01/13/201		
A	REVISED ZONING DR	RAWINGS	04/23/201		
SH	EET NAME:				
SITE PLAN					

PUP2014-00009



SITE PLAN NOTES



PROPOSED VERIZON WIRELESS 50.0' X 50.0' LEASE AREA.



PROPOSED VERIZON WIRELESS 20.0' WIDE ACCESS/UTILITY EASEMENT.

CONSTRUCTION NOTES

PROPOSED VERIZON WIRELESS 40.0' X 40.0' FENCED COMPOUND AREA.

PROPOSED VERIZON WIRELESS 195' MONOPOLE TOWER WITH 4' LIGHTING ROD; 199' TOTAL.

PROPOSED VERIZON WIRELESS 11.7' X 16' EQUIPMENT SHELTER.

PROPOSED VERIZON WIRELESS STAND-BY POWER GENERATOR ON 4.0' X 8.0' CONCRETE PAD.

PROPOSED VERIZON WIRELESS UTILITY STAND.

PROPOSED VERIZON WIRELESS TOWER FOUNDATION.

PROPOSED VERIZON WIRELESS LANDSCAPING.

PROPOSED VERIZON WIRELESS ICE-BRIDGE

PROPOSED VERIZON WIRELESS FENCE, 8' TALL; SOLID RECYCLED PLASTIC, ENGINEERED PLASTIC, OR COMPOSITE FENCING. BROWN COLOR. SEE ILLUSTRATION THIS SHEET.



ILLUSTRATION: FENCING TO BE CONSTRUCTED OF SOLID RECYCLED PLASTIC, ENGINEERED PLASTIC, COMPOSITE OR OTHER SIMILAR MATERIALS AS MAY BE APPROVED BY THE PLANNING DEPARTMENT.

EXHIBIT B

PUP2014-00009



1831 RADY COURT RICHMOND, VA 23222

DESIGNED FOR:



20 S. ROANOKE STREET, PO BOX 619 FINCASTLE, VIRGINIA 24090 540.473.1253 FAX 540.473.1254

DESIGNED BY:

A Z ENGINEERING

441 PALLETS ROAD VIRGINIA BEACH, VIRGINIA 23454 PHONE: 757-672-2339 EMAIL: azoto@cox.net



SITE INFO.:

FLEA MARKET

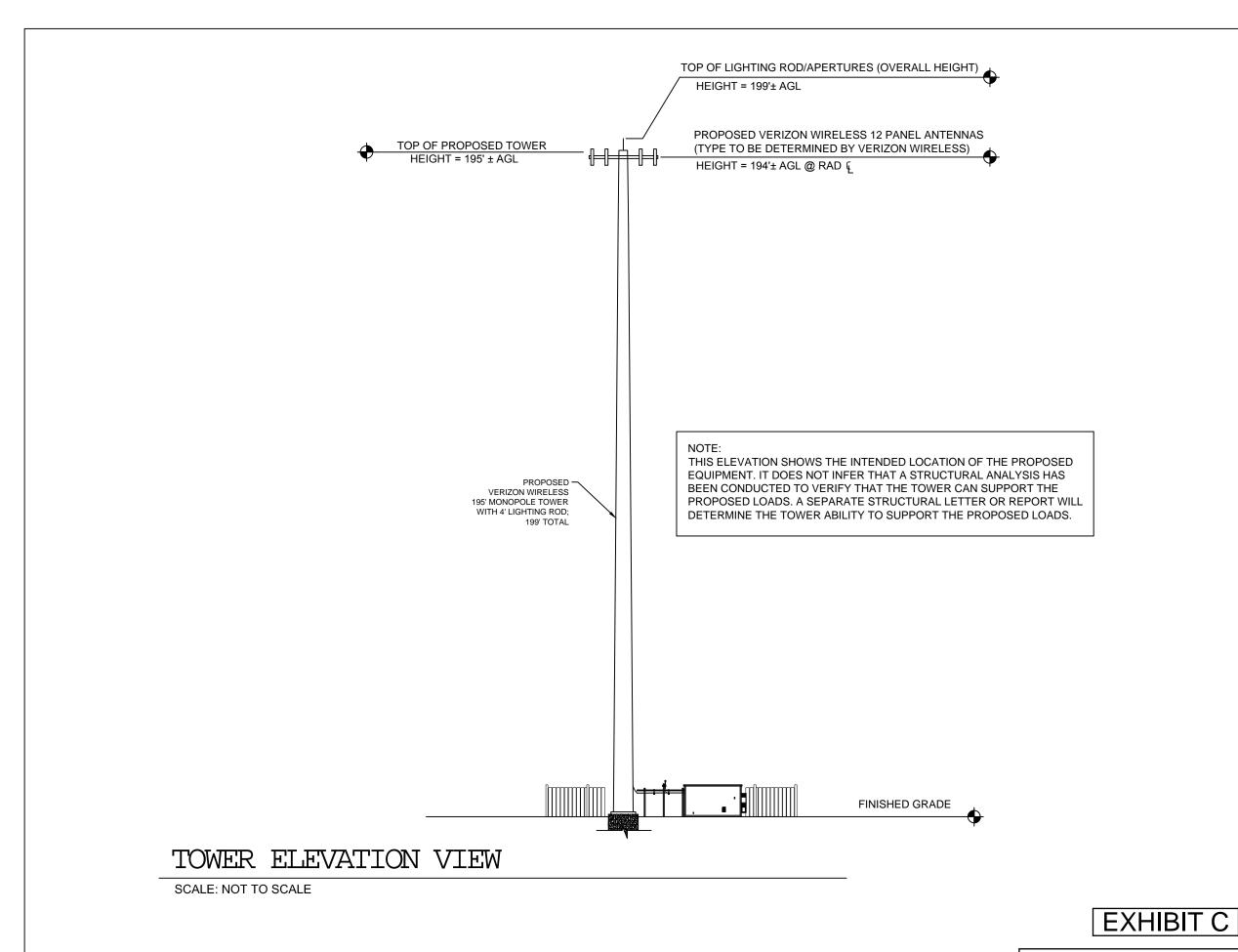
5209 WILKINSON ROAD RICHMOND, VIRGINIA 23227

DESIGN:	ARIAN ZOTO P.E.	
PROJECT NUMBER:	13-023	
SUBMIT	TALS	
ZONING DRAWINGS		01/13/2014
REVISED ZONING D	RAWINGS	04/23/2014
SHEET NAME:		

SITE LAYOUT

SHEET NO.:

C-2





1831 RADY COURT RICHMOND, VA 23222

DESIGNED FOR:



ENGINEERING CONCEPTS

20 S. ROANOKE STREET, PO BOX 619 FINCASTLE, VIRGINIA 24090 540.473.1253 FAX 540.473.1254

DESIGNED BY:

A Z ENGINEERING

A PROFESSIONAL COMPANY

441 PALLETS ROAD VIRGINIA BEACH, VIRGINIA 23454 PHONE: 757-672-2339 EMAIL: azoto@cox.net



SITE INFO.:

FLEA MARKET

5209 WILKINSON ROAD RICHMOND, VIRGINIA 23227

DE	DESIGN: ARIAN ZOTO P.E.					
PR	ROJECT NUMBER: 13-023					
SUBMITTALS						
Δ	ZONING DRAWINGS	3	01/13/2014			
Λ	REVISED ZONING D	RAWINGS	04/23/2014			
SHEET NAME:						
TOWER						

TOWER ELEVATION VIEW

SHEET NO.:

C-3

PUP2014-00009

42314